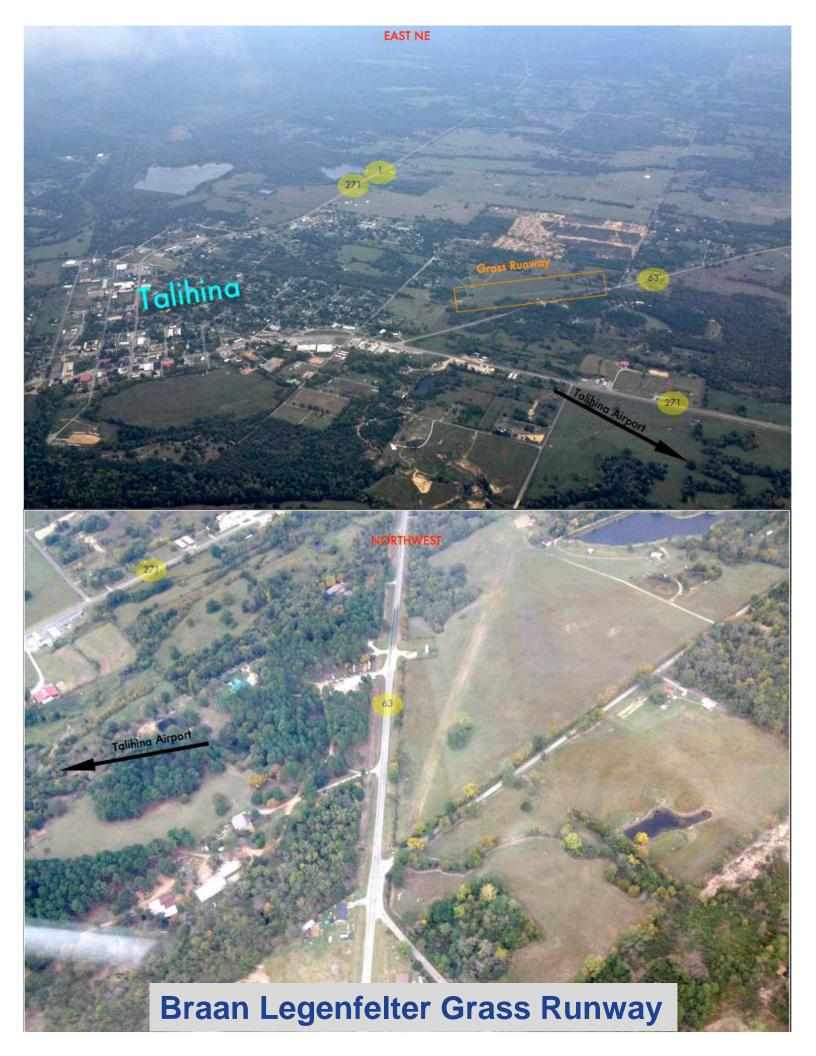
#### INDIAN HIGHWAY



If you must land on the Indian Highway, declare an emergency on the radio. When landing, plan to land over the bridge and roll to what I call the "Turn Out" area. This will give you a place to get your glider off the road. Another place that I might consider to land is a little further south on the east side of the road. This is an east/west direction. I would highly recommend that you take the time to checkout this area before your first flight out of this area.

**Indian Highway** 

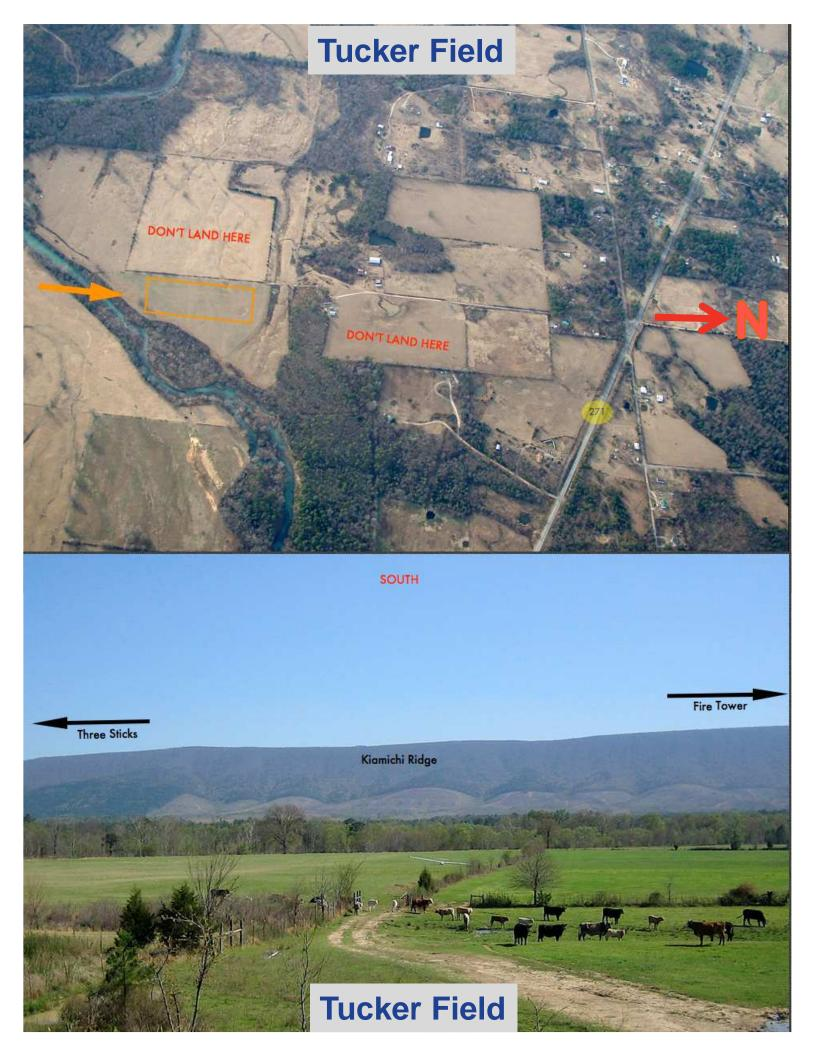




# TOMBSTONE Indian Highway 4 sm Tombstone Ridge

#### **Tombstone**







**Buffalo Ridge** 

#### RICH AND BLACK FORK



Rich Mountain/Black Fork

## AVOID NORTH Talihina Airport 271 Indian HWY Bridge Kiamichi Ridge







The three "sticks" stand for LAND, WOOD, and WATER.

A dedication sign on the sight reads:

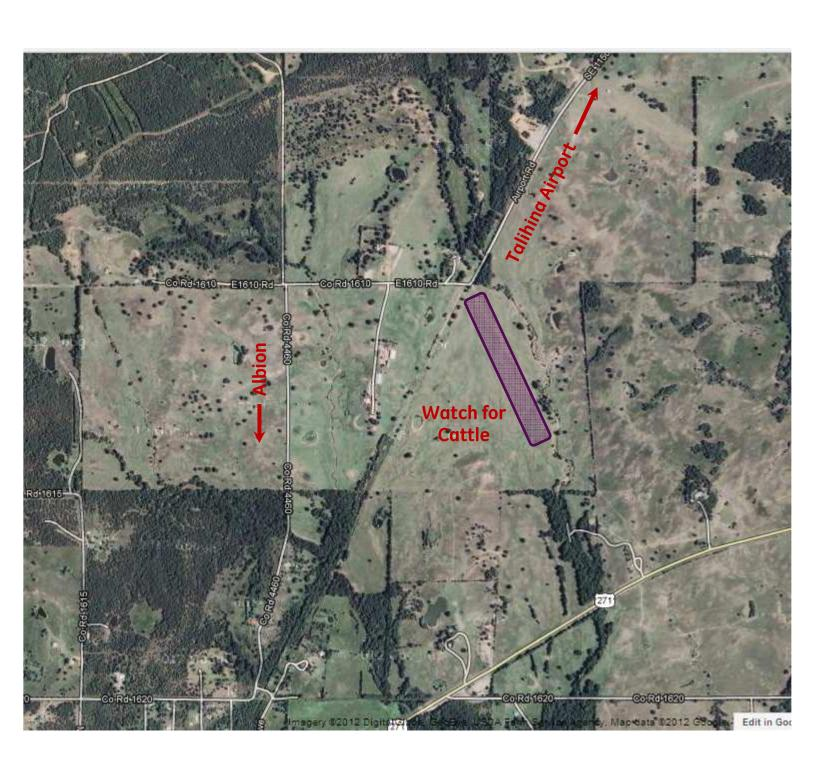
"In Appreciation of the Leadership in the Rapid Development of Our State Roads, Water, Recreation, Forests

"LAND --- WOOD ---WATER"

We, the Grateful Citizens of McCurtain and LeFlore Counties Contribute and Dedicate This Monument to the Following:

SENATOR ROBERT S. KERR
SENATOR MIKE MONRONEY
CONGRESSMAN CARL ALBERT
GOVERNOR RAYMOND GARY

R.G. MILLER



### **Albion Landout**